
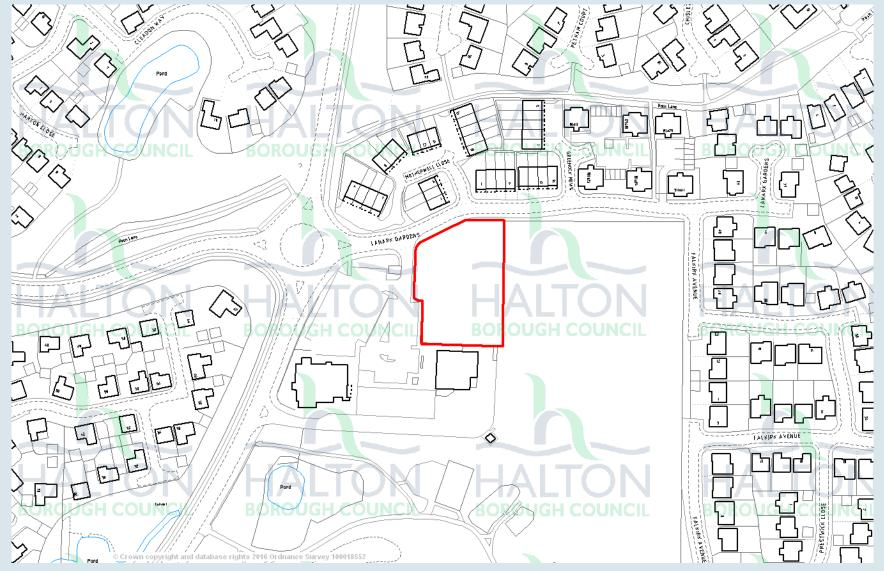
Development Control Committee 8th February 2016









Application Number: 15/00343/FUL

Plan IA: Location Plan





Application Number: 15/00343/FUL

Plan IB: Layout Plan





Application Number: 15/00343/FUL

Plan IC: Proposed Elevations

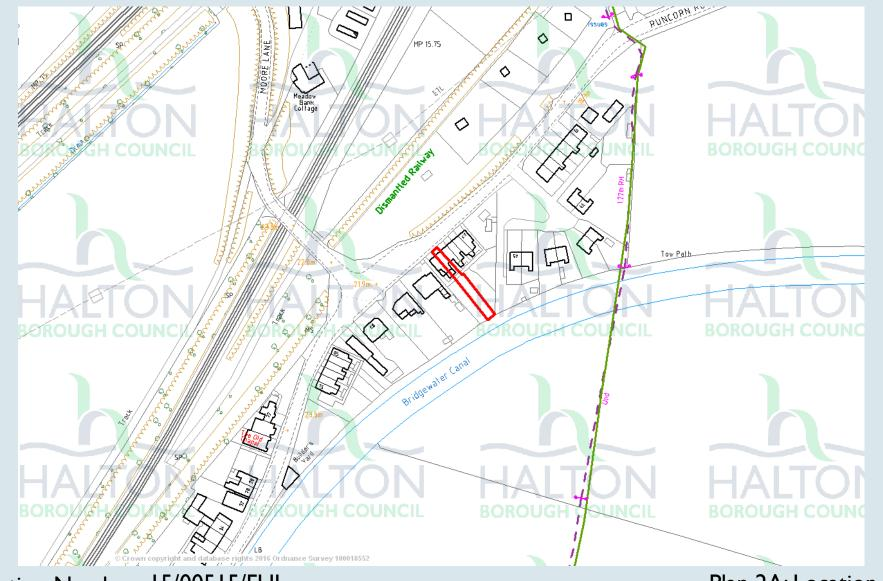




Application Number: 15/00343/FUL

Plan ID: Aerial Photograph

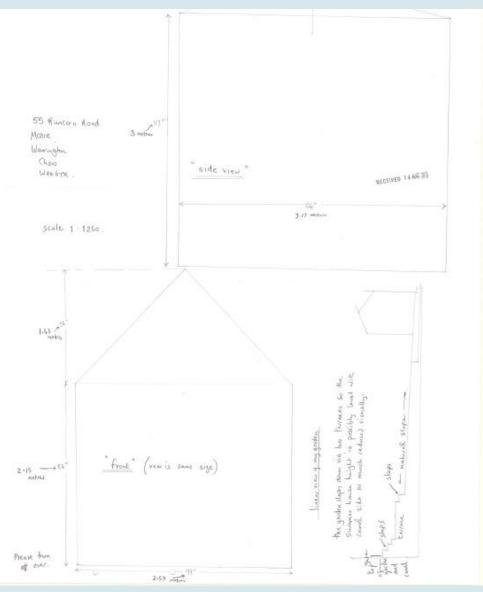




Application Number: 15/00515/FUL

Plan 2A: Location Plan





Application Number: 15/00515/FUL

Plan 2B: Elevations





Application Number: 15/00515/FUL

Plan 2C: Photograph (1)





Application Number: 15/00515/FUL

Plan 2D: Photograph (2)





Application Number: 15/00515/FUL

Plan 2E: Photograph (3)





Application Number: 15/00515/FUL

Plan 2F: Photograph (4)





Application Number: 15/00515/FUL

Plan 2G: Aerial Photograph





Application Number: 15/00563/OUT

Plan 3A: Location Plan

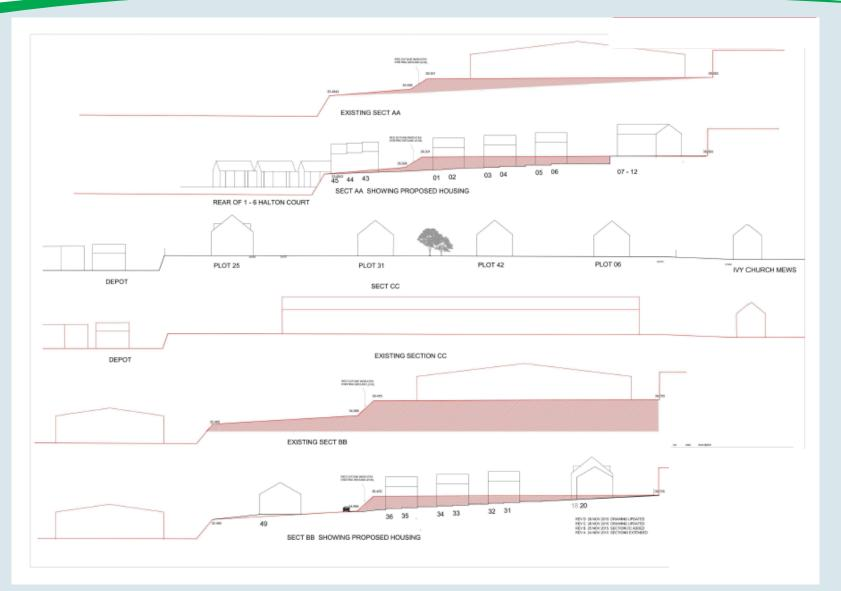




Application Number: 15/00563/OUT

Plan 3B: Layout Plan





Application Number: 15/00563/OUT

Plan3C: Proposed Elevations

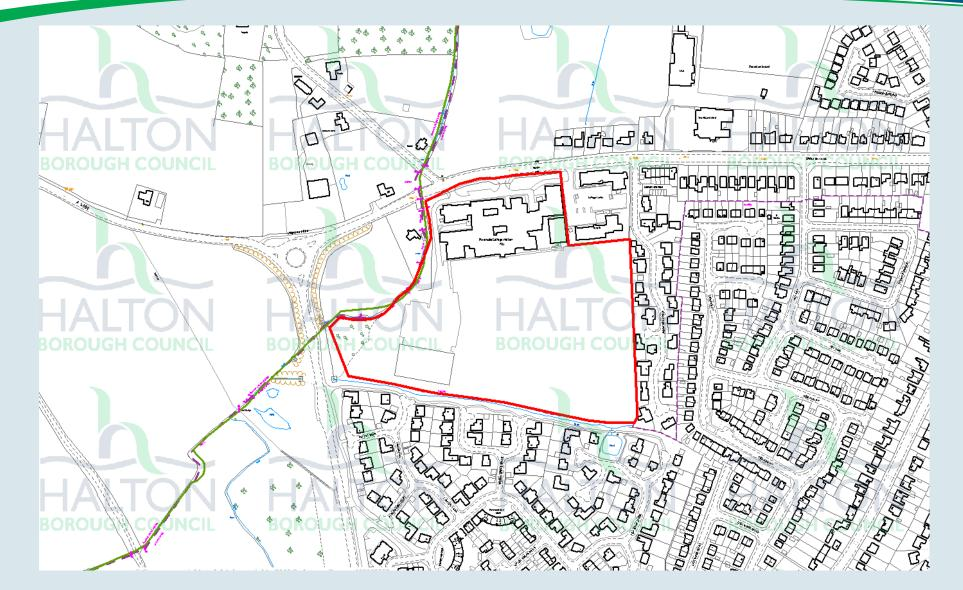




Application Number: 15/00563/OUT

Plan 3D: Aerial Photograph

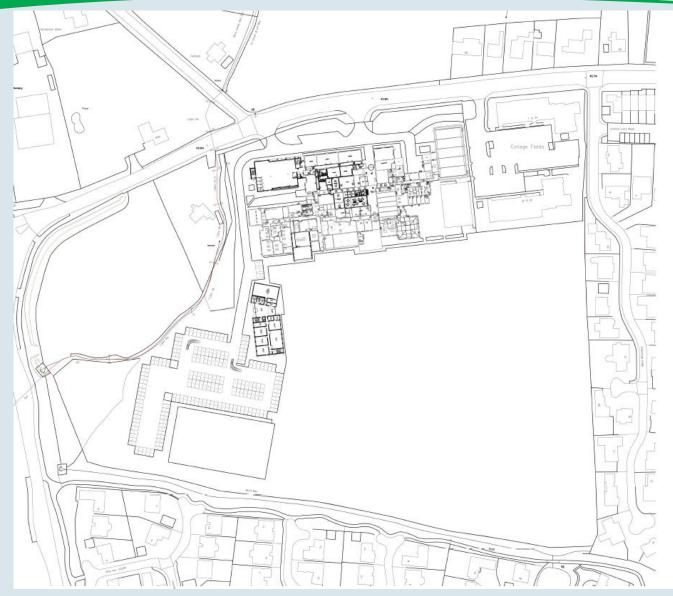




Application Number: 15/00583/FUL

Plan 4A: Location Plan





Application Number: 15/00583/FUL

Plan 4B: Layout Plan





Application Number: 15/00583/FUL

Plan 4C: Proposed Elevations





Application Number: 15/00583/FUL

Plan 4D: Aerial Photograph